KENOSHA COUNTY

BOARD OF SUPERVISORS

RESOLUTION NO.

Subject: RE FLOODPLA		N OF A PARCEL IN THE FOX RIVER	
Original X	Corrected □ 2nd Correction I	□ Resubmitted □	
Date Submit	tted:	Date Resubmitted:	
Extension E	By: Planning, Development & ducation Committee and ministration Committee		
Fiscal Note	Attached □	Legal Note Attached □	
	/: John F. Moyer ior Assistant Corporation Counsel	Signature:	
WHEREAS,	Kenosha County had used grant fun Fox River Floodplain; and	ding in the past to acquire property located in the	
WHEREAS,	more than one hundred (100) residences/parcels have been acquired through this program at no cost to the County until the grant funding ended; and		
WHEREAS, Kenosha County would like to continue to acquire property located in the floodplain to protect the natural resources as well as human life and property investments; and			
WHEREAS, p	WHEREAS, property owner Merrilee Palermo has expressed a willingness to donate her parcel (70-4-120-073-0545) located in the Fox River floodplain/wetland area; and		
WHEREAS, this property consists of a vacant lot located in the floodplain/wetland area with n delinquent taxes owed and no evidence of any type of contamination or activity on th land which would negatively affect the donation (a description of the property is attache hereto); and			

- WHEREAS, it would be necessary for Kenosha County to cover all necessary closing costs associated with this transaction but such cost would be minimal and not expected to exceed \$1,100; and
- WHEREAS, Kenosha County believes it would be in the Public's best interest to acquire the property and cover all costs associated with acquiring said property.
- NOW, THEREFORE, BE IT RESOLVED that the Kenosha County Board of Supervisors hereby authorizes and approves the acceptance of this land donation of parcel 70-4-120-073-0545 located in the Fox River floodplain/wetland area in Kenosha County;
- BE IT FURTHER RESOLVED that the Kenosha County Board of Supervisors hereby authorizes an amount not to exceed \$1,100 to be funded and used to pay all costs associated with acquiring this property; and

Resolution - Fox River Floodplain Donation Page 2

THEREFORE BE IT FURTHER RESOLVED, that the Kenosha County Executive and County Clerk are hereby authorized to execute the appropriate documents in order to execute this transaction in accordance with State law.

Dated at Kenosha County, Wisconsin, this	day of	2018	3.
Respectfully submitted by:			
PLANNING DEV/EEC COMMITTEE	Aye	<u> No</u>	<u>Abstain</u>
Erin Decker, Chair			
Mike Skalitzky, Vice Chair			
Mark Nordigian			
John Poole			
Zach Rodriguez			
FINANCE/ADMINISTRATION COMMITTEE	<u>Ayı</u>	<u> No</u>	<u>Abstain</u>
Terry Rose, Chair			
Ron Frederick, Vice Chair			
Jeffrey Gentz			
Michael Goebel			
John O'Day			
Edward Kubicki			

Kenosha County Administrative Proposal Form

1. Propo	sal Overview			
Division:		Department:	Public Works	
	Development			
Proposal	Summary (attach explana	tion and required	documents):	
Provide fu	unding for the cost of acqu	iring a property co	onsisting of one lot i	n the Fox River
noodplain	Specifically, this propert	y's owner is intere	ested in donating the	eir property to
Kenosna	County. It is estimated the	closing costs an	id related expenditu	res associated
this donat	iring this property will be a	pproximately \$1,0	000 total. There is a	authority to accept
uns donai	tion and available funds as	per the attachme	ents.	
Dept /Divi	ision Head Signature: 🥖	11.711-	Et allon 5	Date: 8/38/18
Copt./Divi	Sign riedd Olghaldie.	voy, in c	sue we	ate: 0/60/18
2. Depart	ment Head Review	P		
Comment				
_				
Recomme	endation: Approval 🔯 N	on-Approval		
Danadasa		>11 -		0
Departme	nt Head Signature:	MANG	Date:	8-29-18
3 Finance	e Division Review	3-70		
Comment				
Commission	.			
	. /			
Recomme	ndation: Approval N	on-Approval		
				01-1-
Finance Si	ignature:	1)	Date:	8/29/18
		/ (//		A
	Executive Review	1		
Comments	B: ***	V		
	ž.			
Action: A	Approval Non-Approva	á 🗆		,
	AE 2441 14011-APPLOA	" 🗀		11 1
Executive	Signature:	1 mm	Date:	0/29/19
	0 1/1/6	ev-	Date.	01141
Davis				

KENOSHA COUNTY

Application for Lot Donation to Kenosha County

I/We offer to donate to Kenosha County the following lot(s) described below.

	Legal I	Description*	
Parcel ID	Section	Block	Lot
70-4-120-073-0545	7	2 -	10
70-4-120-073-0545 GK (5-4-120-073-075			

(*Legal Description is the short legal identification on the Kenosha County Property Appraiser's Data Sheet)

The following information must be provided to Kenosha County with this application.

- A copy of the original deed to the property.
- A copy of any documents reflecting changes to the Grantees under the deed resulting from, but not limited to, death, divorce, or incompetence.

By signing this application, you acknowledge that you understand and agree to the following:

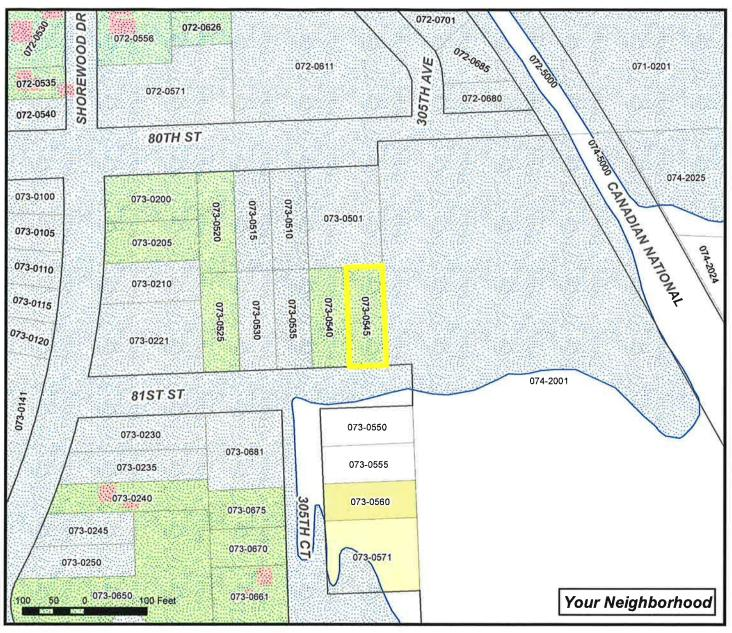
- That your offer to donate the lot(s) does not guarantee, in and of itself, that the lot(s) will be accepted by Kenosha County.
- That all ad valorem taxes, and all other outstanding assessments and liens against the property must be paid as of the date of closing.
- That, if your offer to donate the lot(s) is/are accepted by the County, the donation may qualify as a charitable
 contribution under U.S. Internal Revenue Service rules and regulations and that Kenosha County cannot
 advise you with regard to those regulations.
- That it is your responsibility to contact your local Internal Revenue Service office prior to the transfer of the
 property to Kenosha County to determine if this particular lot donation qualifies as a Charitable Contribution
 under Internal Revenue Service rules and regulations and how they apply to your particular situation.


Name and Telephone Number (Please Print)	Signature	Date
MERRILEE PALERMO	Meniles & Palemes	3/11/18
(MRS JUSEPH PALERMO)		
(512) 255-4974		

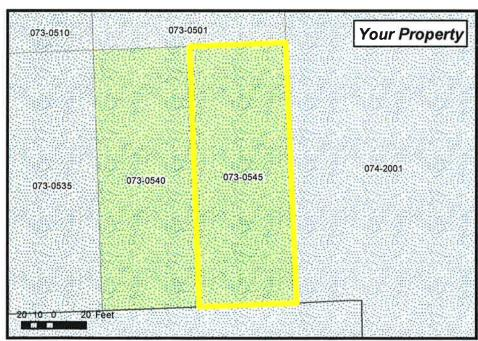
Please return this signed application and accompanying documents to:

Teri A. Jacobson – County Treasurer Kenosha County Administrative Building 1010 – 56th Street Kenosha, WI, 53140

Telephone: (262) 653-2542 Fax: (262) 653-2564







KENOSHA COUNTY INTERACTIVE MAPPING

100

Legend

Street Centerlines

Right-of-Ways

Water Features

Parcels

Certified Survey Maps

998

99

9791

9791

9 791

99

6790 6790-940

962.5

1625

1625

320-340

81,231 1250-370 13,231

Condominiums

Subdivisions

. Municipal Boundaries



09

99

1 inch = 100 feet

Date Printed: 6/27/2018

DISCLAIMER This map is neither a legally recorded map nor a survey and is not intended to be used as one. This drawing is a compilation of records, data and information located in various state, county and municipal offices and other sources affecting the area shown and is to be used for reference purpose sonly. Kenosha County is not responsible for any inaccuracie's herein contained. If discrepandes are found, please contaid Kenosha County.

:09

979

.09

305THC

Lot 10 of the First Addition to Fox River Dells, a subdivision of Government Lot 3, which lies within the Northeast Quarter of the Southwest Fractional Quarter of Section Number 7, Town 1 North, Range 20 East of the Fourth Principal Meridian, in the Village of Salem Lakes, County of Kenosha, State of Wisconsin.