

#### COUNTY BOARD OF SUPERVISORS

#### NOTICE OF MEETING

NOTE: UNDER THE KENOSHA COUNTY BOARD OF RULES OF PROCEDURE ANY REPORT, RESOLUTION, ORDINANCE OR MOTION APPEARING ON THIS AGENDA MAY BE AMENDED, WITHDRAWN, REMOVED FROM THE TABLE, RECONSIDERED OR RESCINDED IN WHOLE OR IN PART AT THIS OR AT FUTURE MEETINGS. NOTICE OF SUCH MOTIONS TO RECONSIDER OR RESCIND AT FUTURE MEETINGS SHALL BE GIVEN IN ACCORDANCE WITH SEC. 210(2) OF THE COUNTY BOARD RULES, FURTHERMORE, ANY MATTER DEEMED BY A MAJORITY OF THE BOARD TO BE GERMANE TO AN AGENDA ITEM MAY BE REFERRED TO THE PROPER COMMITTEE. ANY ITEM SCHEDULED FOR THE FIRST OF TWO READINGS IS SUBJECT TO A MOTION TO SUSPEND THE RULES IN ORDER TO PROCEED DIRECTLY TO DEBATE AND VOTE. ANY PERSON WHO DESIRES THE PRIVILEGE OF THE FLOOR PRIOR TO AN AGENDA ITEM BEING DISCUSSED SHOULD REQUEST A COUNTY BOARD SUPERVISOR TO CALL SUCH REQUEST TO THE ATTENTION OF THE BOARD CHAIRMAN.

NOTICE IS HEREBY GIVEN the Regular County Board Meeting of the Kenosha County Board of Supervisors will be held virtually on Tuesday, the 19th of January, 2021 at 7:30PM. No inperson access will be available. The meeting will be available via live video stream by visiting kenoshacounty.org. The meeting will also be accessible for public monitoring by calling 1-408-418-9388 Access Code: 146 891 9197. The following will be the agenda for said meeting:

- A. Call To Order By Chairman O'Day
- B. Pledge Of Allegiance
- C. Roll Call Of Supervisors
- D. Citizen Comments

Citizens wishing to comment may do so either virtually or in writing.

- To make a comment virtually, you must register by submitting a request via email to the County Clerk at [EMAIL PROTECTED] NO LATER than 5:00 PM on Monday, January 18th, 2021, so that appropriate preparations can be made.
- To make a public comment in writing submit such comments to [EMAIL PROTECTED] before 4:30 PM on Tuesday, January 19th, 2021. The comment will be provided electronically to the members of the Board and made part of the minutes.
- E. Announcements Of The Chairman
- F. COUNTY BOARD CHAIRMAN APPOINTMENTS

Supervisor Sandra Beth To Serve On The Land And Water Conservation Committee

Documents:

SUPERVISOR SANDRA BETH - LAND AND WATER CONSERVATION COMMITTEE.PDF

Supervisor Daniel Gaschke To Serve On The Land And Water Conservation Committee

Documents:

## SUPERVISOR DANIEL GASCHKE - LAND AND WATER CONSERVATION COMMITEE.PDF

- G. Supervisor Reports
- H. NEW BUSINESS
- Ordinance First Reading, Two Required
  - 20. From The Public Works/Facilities Committee An Ordinance To Enact A Four-Way Stop At The Intersection Of County Trunk Highway "K" And County Trunk Highway "B" In The Town Of Brighton And The Village Of Paddock Lake.

Documents:

#### ORDINANCE.PDF

- J. Resolution One Reading
  - 63. From The Finance & Administration Committee A Resolution To Approve The Appointment Sharon Acerbi To The Kenosha County Library System Board

Documents:

#### RES 2021 ACERBI APPT LIBRARY BOARD.PDF

64. From The Finance & Administration Committee A Resolution To Accept And Utilize Wisconsin Land Information Program Grant Funding For Kenosha County Land Records Modernization Project Activities

Documents:

#### RES WI LAND INFO GRANT.PDF

65. From The Finance & Administration Committee A Resolution Authorizing Transfer Of Twelve Parcels Taken By Tax Deed To The State Of Wisconsin Department Of Natural Resources For Unpaid Taxes And Recording Fees

Documents:

# RESOLUTION AUTHORIZING TRANSFER OF 12 TAX DEED PARCELS TO DNR.PDF

66. From The Finance & Administration Committee A Resolution Regarding To Approve Kenosha County's Intent To Self-Insure For Worker's Comp

Documents:

#### RES WORKERS COMP 01-2021.PDF

67. From The Human Services Committee A Resolution To Request Increased Funding From The State For County Child Support Services

Documents:

68. Resolution From The Judiciary & Law Enforcement Committee To Approve The Appointment Of Jennifer Freiheit To Serve As A Member Of The Local Emergency Planning Committee (Group #2-Health Service)

Documents:

RESOLUTION TO APPROVE JEN FREIHEIT TO EMERGENCY PLANNING COMMITTEE.PDF

69. From The Public Works & Facilities And Finance & Administration Committees A Resolution Regarding Kenosha County Public Snowmobile Trail Funding

Documents:

01-04-2021 RES SNOWMOBILE TRAIL FUNDING.PDF

70. From The Public Works & Facilities And Finance & Administration Committees A Resolution To Maintain Wisconsin Bird City Status And Recognize The 2021 International Migratory Bird Day Proclamation

Documents:

#### 2021-1-04 BIRD CITY RESOLUTION.PDF

- K. Motion To End The Suspension Of The Rules Allowing For Remote Attendance At And Participation In Meetings.
- L. COMMUNICATIONS
  - Communications From Andy M. Buehler Regarding Future Items Scheduled Before The Planning, Development & Extension Education Committee

Documents:

02-10-2021 PDEEC COMMUNICATIONS SIGNED.PDF

- M. CLAIMS
  - 25. Lisa Spaay Vehicle Damage

Documents:

GL-01-21 LISA SPAAY.PDF

- N. Approval Of The November 12, 2020 And January 5, 2021 Minutes By Supervisor Pomaville
- O. Adjourn



1st DISTRICT WILLIAM GRADY 2ND DISTRICT TERRY W. ROSE 3RD DISTRICT JEFFREY GENTZ 4TH DISTRICT LAURA J. BELSKY 5TH DISTRICT DAVID CELEBRE 6TH DISTRICT EDWARD KUBICKI 7<sup>TH</sup> DISTRICT DANIEL GASCHKE 8TH DISTRICT ZACH RODRIGUEZ 9TH DISTRICT JOHN J. O'DAY 10TH DISTRICT ANDY BERG 11TH DISTRICT RONALD J. FREDERICK 12TH DISTRICT GABE NUDO 13TH DISTRICT **JOHN FRANCO** 14TH DISTRICT BOYD FREDERICK 15TH DISTRICT AMY MAURER 16TH DISTRICT JERRY GULLEY 17TH DISTRICT JEFF WAMBOLDT 18TH DISTRICT MONICA M. YUHAS 19TH DISTRICT SANDRA BETH 20<sup>TH</sup> DISTRICT SHARON POMAVILLE 21ST DISTRICT MARK NORDIGIAN 22ND DISTRICT

ERIN DECKER 23<sup>RD</sup> DISTRICT LON WIENKE

# **COUNTY OF KENOSHA**

**BOARD OF SUPERVISORS** 

John J. O'Day Chairman Monica M. Yuhas Vice Chairwoman

1010 56<sup>th</sup> St. Kenosha, WI 53140

January 15, 2021

County Board Appointment Land and Water Conservation Committee

Pursuant to Section 92.06 (1) (b), Wisconsin Statutes, I, John O'Day, Chair, Kenosha County Board of Supervisors, hereby appoint: Supervisor Sandra Beth, 19<sup>th</sup> District Representative,

to the Kenosha County Land and Water Conservation Committee. Her service shall commence immediately upon confirmation by the Kenosha County Board of Supervisors and shall expire two years thereafter, or until a successor is appointed, whichever is later.

John J. O'Day

Chair

Kenosha County Board of Supervisors

## County of Kenosha

# Board of Supervisors Resolution No. \_\_\_\_

Subject: RESOLUTION TO APPROVE THE APPOINTMENT OF SANDRA BETH TO SERVE ON THE KENOSHA					
	COUNTY LAND AND WATER CONSERVATION COMMITTEE				
Original V	Carrantad	and Composition	Deculositied		
Original _X_	Corrected	2 <sup>nd</sup> Correction	Resubmitted		
Data Cubmittad	January 15, 2021	Data require			
Date Submitted.	Date Submitted: January 15, 2021 Date resubmitted:				
Submitted by: Chair John O'Day					
Fiscal Note Attached: Legal Note Attached:					
Prepared By: Corporation Counsel Joseph M. Cardamone III					

**WHEREAS**, Section 92.06, Wisconsin Statutes, details the creation and membership of county land conservation committees; and

WHEREAS, Section 92.06 (1) (b) requires that the County Board appoint members to the county land conservation committee; and

**WHEREAS**, Supervisor Sandra Beth is hereby presented to the Board for by its Chair appointment to the Kenosha County Land and Water Conservation Committee;

**NOW THEREFORE BE IT RESOLVED,** That the County Board of Supervisors hereby confirms the appointment of Supervisor Sandra Beth to the Kenosha County Land and Water Conservation Committee to serve for a term of two years from confirmation, or until such time as a successor is appointed, whichever is longer.

Respectfully submitted by:

John O'Day

Chairman, Kenosha County Board of Supervisors



1st DISTRICT WILLIAM GRADY 2<sup>ND</sup> DISTRICT TERRY W. ROSE 3RD DISTRICT IEFFREY GENTZ 4<sup>TH</sup> DISTRICT LAURA J. BELSKY 5TH DISTRICT DAVID CELEBRE 6TH DISTRICT EDWARD KUBICKI 7TH DISTRICT DANIEL GASCHKE 8TH DISTRICT ZACH RODRIGUEZ 9TH DISTRICT IOHN I. O'DAY 10TH DISTRICT ANDY BERG 11TH DISTRICT RONALD J. FREDERICK 12TH DISTRICT GABE NUDO 13TH DISTRICT JOHN FRANCO 14TH DISTRICT **BOYD FREDERICK** 15TH DISTRICT AMY MAURER 16TH DISTRICT **IERRY GULLEY** 17TH DISTRICT **IEFF WAMBOLDT** 18TH DISTRICT MONICA M. YUHAS 19TH DISTRICT SANDRA BETH 20TH DISTRICT SHARON POMAVILLE 21ST DISTRICT

MARK NORDIGIAN
22ND DISTRICT
ERIN DECKER
23RD DISTRICT
LON WIENKE

## **COUNTY OF KENOSHA**

**BOARD OF SUPERVISORS** 

John J. O'Day Chairman Monica M. Yuhas

Vice Chairwoman

1010 56<sup>th</sup> St. Kenosha, WI 53140

January 15, 2021

County Board Appointment
Land and Water Conservation Committee

Pursuant to Section 92.06 (1) (b), Wisconsin Statutes, I, John O'Day, Chair, Kenosha County Board of Supervisors, hereby appoint: Supervisor Daniel Gaschke, 7<sup>th</sup> District Representative,

to the Kenosha County Land and Water Conservation Committee. His service shall commence immediately upon confirmation by the Kenosha County Board of Supervisors and shall expire two years thereafter, or until a successor is appointed, whichever is later.

John J. O'Day

Chair

Kenosha County Board of Supervisors

# **County of Kenosha**

# Board of Supervisors Resolution No. \_\_\_\_

Subject: RESOLUTION TO APPROVE THE APPOINTMENT OF DANIEL GASCHKE TO SERVE ON THE KENOSHA COUNTY LAND AND WATER CONSERVATION COMMITTEE				
Original _X_	Corrected	2 <sup>nd</sup> Correction	Resubmitted	
Date Submitted:	January 15, 2021	Date resubmitte	ed:	
Submitted by: Chair John O'Day				
Fiscal Note Attached: Legal Note Attached:				
Prepared By: Corporation Counsel Joseph M. Cardamone III				

**WHEREAS**, Section 92.06, Wisconsin Statutes, details the creation and membership of county land conservation committees; and

WHEREAS, Section 92.06 (1) (b) requires that the County Board appoint members to the county land conservation committee; and

**WHEREAS**, Supervisor Daniel Gaschke is hereby presented to the Board for by its Chair appointment to the Kenosha County Land and Water Conservation Committee;

**NOW THEREFORE BE IT RESOLVED,** That the County Board of Supervisors hereby confirms the appointment of Supervisor Daniel Gaschke to the Kenosha County Land and Water Conservation Committee to serve for a term of two years from confirmation, or until such time as a successor is appointed, whichever is longer.

Respectfully submitted by:

John O'Day

behn O'Day

Chairman, Kenosha County Board of Supervisors

# Kenosha County Administrative Proposal Form

<u>1. Proposal Overview</u> Division: Highway Department: Public Works
Proposal Summary (attach explanation and required documents):
To create an ordinance to enact a Four-Way Stop at the intersection of County Trunk Highway "K" and County Trunk Highway "B" in the Town of Brighton and Village of Paddock Lake.
Dept./Division Head Signature: Church Abongwa Date: 12-17-20
2. Department Head Review Comments:
Recommendation: Approval Non-Approval
Department Head Signature: Date: 12-18-20
3. Finance Division Review Comments:
Recommendation: Approval Mon-Approval
Finance Signature: Date: 12/17/20
4. County Executive Review Comments:
Action: Approval Non-Approval Date: Mon-Approval Date: Date: Date: Mon-Approval Date: Mon
Revised 01/11/2001

### Kenosha



# County

Subject: To create an ordinance to enact a Four-Way Stop at the intersection of County Trunk Highway "K" and County Trunk Highway "B" in the Town of Brighton and Village of Salem Lakes.			
Original	rection   Resubmitted		
Date Submitted: 01/04/2021	Date Resubmitted:		
Submitted by: PW/Facilities Committee			
Fiscal Note Attached $lacksquare$	Legal Note Attached 🗖		
Prepared by: Clement Abongwa, Director, Division of Highways	Signature:  Chunul Abongwa		

#### BOARD OF SUPERVISORS

ORDINANCE 1	NO.
-------------	-----

The County Board of Supervisors of Kenosha County, Wisconsin does hereby ordain:

Kenosha County Ordinance, Section 7.025 on  $\frac{\text{TRAFFIC CONTROLS}}{\text{Nereby amended by creating Section (2) (hh) as follows:}$ 

(hh) Four-Way Stop on intersection of County Trunk Highway "K" and County Trunk Highway "B". Traffic from all directions shall stop at the intersection of C.T.H. "K" and C.T.H. "B", and a Stop sign shall be placed at each corner of the intersection. This intersection is located in said Kenosha County, Wisconsin in the Town of Brighton and Village of Salem Lakes.

Committee:	Aye	Nay	Abstain	Excused
Supervisor Grady Bill Grady, Chairperson	х			
John Franco, Florance Chairperson	х			
Laura Belsky  Laura Belsky	х			
Andy Berg	X			
Gabe Nudo  DocuSigned by:  Supervisor fomaville  280907002EA64A4  Sharon Pomaville	X			
Zach Rodriguez				



### COUNTY OF KENOSHA

Raymond G. Arbet, Director
Department of Public Works & Development Services

Clement Abongwa, Director Division of Highways 19600 75<sup>th</sup> Street, Suite 122-1 Bristol, Wisconsin 53104 (262) 857-1870

(202) 857-1870 Fax: (262) 857-1885

To:

Members,

**Public Works/Facilities Committee** 

From:

Clement Abongwa, Director

**Division of Highways** 

Date:

January 4, 2021

Subject:

CTH 'K' and CTH 'B' Intersection Safety Review in the Town of

Brighton.

### **Background Information**

The Division of Highways performed the "Kenosha County Highway Safety Screening Study" in 2019 to identify and rank traffic safety issues for all County trunk highways and intersections.

The Safety Screening Study identified the intersection at CTH K and CTH B among the top ten intersections with safety concerns. In addition to this ranking, we have received contacts from the County Supervisor from the district where this intersection is located, Town of Brighton officials and concerned residents regarding the safety of this intersection. The concerns expressed were generally regarding vehicular crashes, near misses and requests to convert the 2-Way Stop to a 4-Way Stop intersection.

A formal review of this intersection was conducted using the guidelines stipulated in the national "Manual on Uniform Traffic Control Devices". The full report outlines the results of the investigation and recommended mitigation measures designed to enhance traffic safety at this intersection. The Executive Summary that follows highlights the key elements from the report.

### **Executive Summary**

- The most significant safety issue identified for this intersection is the existence of a "sight distance deficiency" due to a combination of topography, road curvature and private property foliage present on the northeast corner of this intersection.
- The intersection has an annual average crash rate of 3.16 MEV (crash rate per million entering vehicles), significantly higher than the State of Wisconsin annual average crash rate of 0.94 MEV for rural intersections.
- A 4-Way Stop warrant is met at this intersection because of the identified sight distance issue which would be significantly mitigated by a 4-Way stop control.



### **COUNTY OF KENOSHA**

Raymond G. Arbet, Director Department of Public Works & Development Services Clement Abongwa, Director Division of Highways 19600 75<sup>th</sup> Street, Suite 122-1 Bristol, Wisconsin 53104 (262) 857-1870 Fax: (262) 857-1885

• It appears a 4-Way Stop control could mitigate 87 percent of the crashes at this intersection and the associated economic loss.

Taking all the above into consideration, the recommendation is to install a 4-Way Stop control at the intersection at CTH K and CTH B incorporating 36"X36" signage.

# TRAFFIC SAFETY EVALUATION AT THE COUNTY TRUNK HIGHWAY K (CTH K) AND COUNTY TRUNK HIGHWAY B (CTH B) INTERSECTION

#### Study Timeframe: November 2020

#### **Table of Contents**

- I. Purpose of the Study
- II. Problem Statement and Study Justification
- III. Study Methodology
- IV. Intersection Geometry
- V. 2019 Intersection Safety Review
- VI. 4-Way Stop Warrant Review
- VII. Temporary 4-Way Stop Control Trial
- VIII. Summary of the Intersection Safety Review Determination
- IX. Recommendations

#### I. Purpose of the study

The purpose of this study is to carry out a comprehensive safety review of the intersection at CTH K and CTH B with the goal of determining and implementing a cost-effective traffic safety enhancement to mitigate crashes at the said intersection.

#### II. Problem Statement and Study Justification

The Division of Highways performed a "Kenosha County Highway Safety Screening Study" in 2019 to identify safety issues along County highway corridors and their intersections. The safety study identifies the intersection at CTH K and CTH B among the top 10 intersections with safety concerns. The safety concerns of some of the intersections on the list of 10 have been addressed or would be addressed by ongoing projects. The CTH K and CTH B intersection is not in an area where there is an ongoing project and neither have the issues at the intersection been addressed. The County, therefore, is evaluating the safety concerns at this intersection to determine cost-effective mitigation measures to address the issues.

In addition to this ranking, we have received contacts from the County Supervisor from the district where this intersection is located, Town of Brighton officials and concerned residents regarding the safety of this intersection. The concerns expressed were generally regarding vehicular crashes, near misses and requests to convert the 2-Way Stop to a 4-Way Stop intersection.

#### III. Study Methodology

The study employed guidelines outlined in the Manual on Uniform Traffic Control Devices (MUTCD) as the basis for evaluating the intersection safety and to determine suitable countermeasures to mitigate safety concerns at the said intersection. The following criteria were considered in this study; intersection geometry, sight distance, crash history, intersection approaching speed and evaluating the intersection on the criteria for a 4-Way Stop.

#### IV. Intersection Geometry

The CTH K and CTH B intersection is a slightly skewed 4-leg intersection with a 2-Way Stop on CTH K's east and west approaches. There is slope on the north and south leg of the intersection that seems to limit the sight distance at the southwest corner and worsen the severity of the sight distance issue on the northeast corner. Exhibit I illustrates the geometric layout of the intersection.




Exhibit I: CTH K and CTH B Intersection Layout

#### V. 2019 Intersection Safety Review

A comprehensive countywide safety study carried out in 2019 ranks the intersection at CTH K and CTH B 8<sup>th</sup> among the intersections with the most severe safety issues when compared with other intersections on County highways. The study estimated a 5-year economic loss of \$285,000 as result of crashes that occurred during the 5-year study period. The intersection is also ranked 2<sup>nd</sup> with the highest 5-year annual crash rate of 3.16 MEV (crash rate per million entering vehicles) which is higher than the State of Wisconsin annual average crash rate of 0.94 MEV for rural intersections. A summary of the study report is highlighted in Exhibit II.

### **Exhibit II: Intersection Safety Study**

#### Intersection Collision Diagram Location: CTH K (60th St) & CTH B (288th Ave) From: 1/1/2014 Municipality: Salem To: 12/31/2018 0 Months County Kenosha AADT: 2,610 Traffic Control: Minor Street Stop GPS Coordinates: 42.582556, -88.158583 POTAL CHASHES (5 WLS): ANTE, CRASHES/WAR 0 97,500 4,600 a TOTAL 15 \$ MCLOSS": Dev. ME Miss Crashes y East Lag 2015 2056 2017 4,000 0 0% 2 13% 4 37% = a 700 2 19% 0 0% 4 37% ON 0 0 Ð o ۵ 0 ò Ф Œ 0 D 4 0 ø Ø 0 ٥ 0 D 0 0 0 0 ø 0 4 0 0 Ф æ op 0 0 0 0 0 D 0 ø 0 ø ß a D 0 0 0 0 0 0



### VI. 4-Way Stop Warrant Review

The intersection at CTH K and CTH B was also evaluated to determine whether any criteria was met to indicate the merits to implement a 4-Way stop control at this intersection. The evaluation determination is summarized in Exhibit III 4-Way Warrant Matrix.

**Exhibit III: 4-Way Warrant Matrix** 

SN	CRITERIA DESCRIPTION	WARRANT	FIELD CONDITIONS	DETERMINATION
1	ANNUAL CRASHES	≥ 5	3	Nominal
2	Volume			
	a) Major approach average vehicular volume per hour for any 8 hours	≥ 300	130	Not Met
	b) Minor approach average counts for peds/vehicular/cyclists per hour for any 8 hours	≥200	115	Not Met
	c) Delay at highest hour	≥30 secs	None	Not Met
3	85 <sup>TH</sup> PERCENTILE SPEED ON MAJOR ROAD EXCEEDS 40MPH			
	a) Major approach average vehicular volume per hour for any 8 hours	≥210	130	Not Met
	b) Minor approach average counts for peds/vehicular/cyclists per hour for any 8 hours	≥140	115	Not Met
4	SIGHT DISTANCE	At least one corner	Obstruction at northeast and southwest corners	Met
5	ANY UNSAFE CONDITIONS APPARENT TO THE MOTORISTS	Creating safety issues at the intersection	Horizontal curves & slope on approaching north and south legs of the intersection	Met

#### a. Annual Crashes

This intersection has an annual average of 3 crashes a year which is lower than the threshold number to merit a 4-Way stop. It was also observed that 87% (13 out of the 15) of the crashes that occurred during the last five years could be corrected by implementing a 4-Way stop control. These observations are consistent with a 2019 safety screening study that ranks this intersection as 8th (out of 20) with the most severe safety concerns when compared with other intersections on County highways. The study report further ranks this intersection 8th on the bases of economic loss (\$285,000) caused by the 5-year crashes at the said intersection. The intersection is ranked 2nd on high crash frequency and has a crash rate of 3.16 MEV which is higher than 0.94 MEV, the State of Wisconsin annual average crash rate for rural intersections. Even though the number of crashes does not merit a 4-Way stop control, staff still recommends a 4-Way stop control on basis of the crash frequency, economic loss and the fact that about 87% of the crashes can be corrected with the implementation of a 4-Way stop control. Exhibit IV denotes the crashes that occurred in the last 5 years at this intersection.

CTH B - CTH K INTERSECTION CRASH DATA (AUGUST 2015 - AUGUST 2020) Light Cored Description 9N772M 11/03/2015 DITY Clear (196) took her may off the men, he's old old o not wan highly forested of olds may: it to year right Lot way CTHO-CTHE Dry 08/20/2010 FO Dry Ciril int 1 (NVII) failed to stop at stop sign and was struck by Unit 2 (18): Angle CD48-CH48 (det ) (dill) may stapped or stop stor, process Fallors to yield right of very Om 1 Ory Clust CD4 B - CD4 A (iii) I (WB) was stopped as stop tiles, proceeded divough intersection, and was struct by their 2 (SB) is divor to year right or very OFLDF7HWRW 09/20/2010 CTH B - CTH A 12/12/2018 CIMB CV9 I 04/02/2019 OF LOD TWI LIN CTO B - FTO B 12 OFLOGVAVORE 11/17/2019 Intersection 11 OFLDG745Gt1 06/13/2020 PID and I find man managery or a Tes B . C. Fee Oley ATT T - COLE

Exhibit IV: 5-year Crash History

#### b. Volume

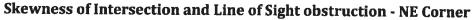
The volume warrant for a 4-Way stop control is not met. However, the annual average daily traffic along CTH K of 1,999 is higher than 1,572 of CTH B making CTH K the major highway. Typically, the stop control is implemented on the minor highway which in this case would be CTH B. Taking the traffic volume into consideration, staff recommends a 4-Way stop control at the intersection.


#### c. 85th Percentile speed


The intersection did not meet the 85th percentile merit for a 4-Way stop.

#### d. Sight Distance

This intersection meets the sight distance warrant for a 4-Way stop. There is significant obstruction of the driver's line of sight at the northeast corner of the intersection due to the skewness of the intersection and the presence of foliage. The severity of the sight distance issue is worsened by the slope of the north and south approaches of the intersection. The sight distance restriction can be mitigated by a 4-Way stop control. The photos below highlight the sight distance issues at the said intersection.







#### VII. Temporary 4-Way Stop Control Trial

The intersection is currently under a pilot temporary 4-Way stop trial to observe the impacts that the 4-Way stop control has on the travelling public. After a month of trial we observed that the travelling public is complying with the 4-Way stop control and the 4-Way stop control did not create any unintended negative impact to the traffic flow at the intersection.

### VIII. Summary of the Intersection Safety Review Determinations

In conclusion, the following determinations were made from the safety evaluation of the intersection at CTH K and CTH B,

The most significant safety issue identified for this intersection is the existence of a "sight distance deficiency"

due to a combination of topography, road curvature and private property foliage present on the northeast corner of this intersection.

- The intersection has an annual average crash rate of 3.16 MEV (crash rate per million entering vehicles), significantly higher than the State of Wisconsin annual average crash rate of 0.94 MEV for rural intersections.
- A 4-Way Stop warrant is met at this intersection because of the identified sight distance issue which would
  be significantly mitigated by a 4-Way stop control. It appears a 4-Way Stop control could mitigate 87 percent
  of the crashes at this intersection and the associated economic loss.

#### IX. Recommendations

Staff recommends a 4-Way stop control at the intersection at CTH K and CTH B based on the findings of the safety review of the intersection at CTH K and CTH B. Staff also recommends increasing the size of the existing 30" X 30" stop signs to a 36" X 36" stop signs to enhance visibility and effectiveness of the signs.



#### BOARD OF SUPERVISORS

RESOLUTION NO.\_\_\_\_

Subject: Reques System Board.	st to Approve the Appointme	ent of Sharon Acerbi to the Ke	nosha County Library
Original□	Corrected	2nd Correction	Resubmitted
Date Submitted: J	anuary 19, 2021	Date Resubmitted:	
Submitted By: Fi	nance & Administration Committee		
Fiscal Note Attach	ned 🗆	Legal Note Attached	
	ra-lin Tappa, Director on of Human Resources	Signature: Pau Ju	Tappe

WHEREAS,

pursuant to County Executive Appointment 2020/21-12, the County Executive has appointed Sharon Acerbi to serve on the Kenosha County Library System Board; and

WHEREAS,

the Finance & Administration Committee has reviewed the request of the County Executive for confirmation of his appointment of the above-named to serve on the Kenosha County Library System Board and is recommending to the County Board the approval of the appointment.

NOW, THEREFORE BE IT RESOLVED, that the Kenosha County Board of Supervisors confirms the appointment of Sharon Acerbi to the Kenosha County Library System Board. Ms. Acerbi's appointment shall be effective immediately and continue until the 31st day of December, 2023 or until a successor is appointed by the County Executive and confirmed by the Kenosha County Board of Supervisors. Ms. Acerbi will serve without pay. Ms. Acerbi will be succeeding herself.

Resolution – Appointment of Sharon Acerbi to the Kenosha County Library System Board Page 2

Approved by:				
FINANCE/ADMINISTRATION COMMITTEE	<u>Aye</u>	<u>No</u>	Abstain	Excused
Terry Rose, Chairman				
Ronald Frederick				
Jeffrey Gentz				
Edward Kubicki				
Monica Yuhas				
John Franco				
Jeffrey Wamboldt				

\FAData\Finance\_Administration Committee\RESOLUTIONS\_ORDINANCES\RES 2021 Acerbi Appt. Library Board.doc

Jim Kreuser, County Executive

1010 – 56<sup>th</sup> Street, Third Floor Kenosha, Wisconsin 53140 (262) 653-2600

Fax: (262) 653-2817

### ADMINISTRATIVE PROPOSAL

### **COUNTY EXECUTIVE APPOINTMENT 2020/21-12**

RE: KENOSHA COUNTY LIBRARY SYSTEM BOARD

TO THE HONORABLE KENOSHA COUNTY BOARD OF SUPERVISORS:

Placing special trust in her judgment and based upon her qualifications, I hereby submit to the Honorable Kenosha County Board of Supervisors for its review and approval the name of

Ms. Sharon Acerbi 1286 40<sup>th</sup> Avenue Kenosha, WI 53144

to serve a three-year term on the Kenosha County Library System Board beginning immediately upon confirmation of the County Board and continuing until the 31<sup>st</sup> day of December, 2023 or until a successor is appointed by the County Executive and confirmed by the Kenosha County Board of Supervisors.

Since her last appointment, Ms. Acerbi has attended 13 of the 16 meetings held. Her 3 absences were excused.

Ms. Acerbi will serve without pay. Ms. Acerbi will be succeeding herself.

Respectfully submitted this 12<sup>th</sup> day of November, 2020.

Jim Kreuser

Kenosha County Executive

# COUNTY OF KENOSHA OFFICE OF THE COUNTY EXECUTIVE JIM KREUSER

# APPOINTMENT PROFILE KENOSHA COUNTY COMMISSIONS, COMMITTEES, & BOARDS

(Please type or print)	
Name: SHARON A. First Middle	ACERBI Last
Residence Address: 1286 40 Ave	
Previous Address if above less than 5 years:	
Occupation: Retired Company	Title
Business Address:	
Telephone Number: Residence 262 552 80 95	Business
Daytime Telephone Number:	
Mailing Address Preference: Business ( ) Resid	ence (🏏)
Email Address:Sacerbie yahoo.com	
Do you or have you done business with any part of Kenosl past 5 years? Yes ( ) No ( )	na County Government in the
If yes, please attach a detailed document.	
Affiliations: List affiliations in all service groups, public scharitable groups, labor, business or professional organization or staff affiliation.	service organizations, social or tion, and indicate if it was a
Special Interests: Indicate organizations or activities in whout may not have been actively involved.	nich you have a special interest
hr O	

<sup>\*</sup>If more space is needed, please attach another sheet.

Kenosha County Commissions, Committees, & Boards Appointment Profile - Page 2

Governmental Services: List services with a	ny governmental unit.
Additional Information: List any qualification benefit the Board, Committee, Commission,	
Conflict Of Interest: It would be inappropriated appointed, to have a member of your immedithat may come under the inquiry or advice of committee. A committee member declared in on any motion where "direct involvement" has embarrassment to you and/or Kenosha Count	fate family directly involved with any action of the appointed board, commission, or no conflict would be prohibited from voting ad been declared and may result in
	Signature of Nominee
	10/23/20
ä	
	Date
Please Return To: Kenosha County E 1010 – 56th Street Kenosha, WI 5314	
(For Office	Lica Only)
(For Office	oscomy)
Appointed To:	
Commission/C	ommittee/Board
Term: Beginning	Ending
Confirmed by the Kenosha County Board on:	:
New Appointment	Reappointment
	Previous Terms:

### Kenosha County Administrative Proposal Form

1. Proposal Overview   Division: Land Information   Department: Information Tecl	nnology			
Proposal Summary (attach explanation and required documents):				
In late 2020, after the 2021 budget was submitted, Kenosha receive for a \$50,000 grant administered by the Wisconsin DOA within the Wis Information Program. This program is administered from fees collected document recordings in the county Register of Deeds offices across the program requires grant funding to be used by counties for land records purposes. This administrative proposal seeks to insert these funds into Please see attached for further information. These funds are to be placed 445460.	consin Land d on real estate e entire state. This modernization the 2021 budget.			
Dept./Division Head Signature:	Date: <u>/2/29/20</u>			
2. Department Head Review Comments:				
Recommendation: Approval Non-Approval				
Department Head Signature:	Date: 12/29/2020			
3. Finance Division Review Comments:				
Recommendation: Approval Non-Approval				
Finance Signature:	Date: 12/29/20			
4. County Executive Review Comments:				
Action: Approval Non-Approval				
Executive Signature: Muse	Date: 130/20			



#### BOARD OF SUPERVISORS

### RESOLUTION NO.

	olution to accept and utilize Wis County Land Records moderniza	consin Land Information Programition project activities.	m grant funding
Original X	Corrected	2nd Correction	Resubmitted
Date Submitted	<u>:</u>	Date Resubmitted:	
Submitted By:	Finance/Administration Committee		
Fiscal Note Att	ached X	Legal Note Attached	
Prepared By:	Scott Schutze, Director Division of Land Information	Signature:	

WHEREAS, Kenosha County participates in the Wisconsin Land Information Program administered by the State of Wisconsin Department of Administration, and

WHEREAS, Kenosha County collects fees from real estate related document recordings in the Kenosha County Register of Deeds Office, and certain portions of those fees are forwarded to the State of Wisconsin Land Information Program for the purpose of redistribution to the counties of the State for land records modernization projects, and

WHEREAS, the Wisconsin Land Information Program has awarded Kenosha County a grant of \$50,000 from the program, and

WHEREAS, the Division of Land Information, after discussion with numerous county Divisions, Elected Offices, and additional stakeholders, desires to utilize this Wisconsin Land Information Program grant for the update of the Kenosha County interactive mapping application, and

WHEREAS, the Kenosha County Land Council, a statutorily required county oversight committee for Wisconsin Land Information Program generated funds, has reviewed and approved the use of these funds for the purpose of updating the Kenosha County interactive mapping application, and

NOW, THEREFORE, BE IT RESOLVED that the Kenosha County Board of Supervisors authorizes the Division of Land Information to act on its behalf and accept and utilize the grant from the Wisconsin Land Information Program in the amount of \$50,000 and amend the budget as per budget modification which is attached and incorporated by reference.

Resolution Regarding	Wisconsin	Land	Information	Program	Grant	Funds
Page 2						

An	prove	d by	v:

FINANCE/ADMINISTRATION COMMITTEE	<u>Aye</u>	<u>No</u>	Abstain	Excused
Terry Rose, Chairman				
Jeffrey Gentz, Vice Chair				
Ron Frederick				
Ed Kubicki				
John Franco				
Monica Yuhas				
Jeff Wamboldt				
JUIT AN UITIOOIAI				

KENOSHA COUNTY EXPE	NSE/REVEN	UE BUDGE	T MODIFICATI	ON FORM								
									DOCUMENT #		G/L DATE	2021
DEPT/DIVISION:	Land Infe	ormation							BATCH#		ENTRY DATE	
PURPOSE OF BUDGET MOD	DIFICATION	(REQUIRED	):	Adjust budge	et for acce	ptance and utilization	n of Wisconsin Land I	Information Program	grant to be used for		10-1-	
	-			land records	modernizz	ation purposes.	To the state of th	anothianon / Yogram	grant to be used for	***		
(1) ACCOUNT			-	(2)		BUDGET CHANG	-				AFTER TRANS	
DESCRIPTION EXPENSES	FUND	DIVISION NUMBER	SUBDIVISION NUMBER	(2) OBJECT	sub- sidiary	(3) EXPENSE INCREASE (+)	EXPENSE DECREASE (-)	(5) ADOPTED BUDGET	(6) CURRENT BUDGET	(7) ACTUAL EXPENSES	(8) REVISED BUDGET	(9) EXPENSE BAL AVAIL
MAPPING	411	50	550	581800	eder eine eine eine eine eine eine eine ei	50,000			0	0	50,000	50,00
		DIVISION	SUBDIVISION	EXPENSE T	OTALS sub-	50,000.00 REVENUE	REVENUE	ADOPTED	CURRENT		REVISED	
REVENUES	FUND 411	NUMBER 50	NUMBER 550	OBJECT 445460	sidiary	DECREASE (+)	INCREASE (-) 50,000	BUDGET 1,000	BUDGET 1,000		BUDGET 51,000	
	VG -			REVENUE 1	TOTALS		50,000.00	1,000.00	1,000.00		51,000.00	
COLUMN TOTALS (EXP TO SEE BACK OF FORM FOR RE		,	PPROVAL FOR B	UDGET MO	DIFICAT	50,000 ION.	50,000		Please fill in all column (1) & (2) Account in (3) & (4) Budget ch (5) Original budget	nformation as require ange requested		
PREPARED BY:	Scott Sch	utze		FINANCE	DIRECTO	OR:	Date		(6) Current budget			

Date

(7) Actual expenses to date

(8) Budget after requested modifications(9) Balance available after transfer (col 8 - col 7).

(required)

COUNTY EXECUTIVE:

### Kenosha County Administrative Proposal Form

1. Proposal Overview	
Division: Elected Offices Department: County Clerk	
Proposal Summary (attach explanation and required documents):	
Resolution Authorizing Transfer Of Twelve Parcels Taken By Tax Dee	d To The State Of
Wisconsin Department of Natural Resources For Unpaid Taxes and Re	ecording Fees
Dept./Division Head Signature: Lesi Bachockin	
Dept./Division Head Signature: The Muhacken	Date: 12-28-20
	erious side and the season of the larger of all the developments of an open proportion and an experience of an
2. Department Head Review	
Comments:	O1 1 131 1 1
All parcels are located in wetland areas and cannot be developed. The	e State will retain
ownership with the federal grant restrictions protecting the parcels.	
Recommendation: Approval Non-Approval	
Department Head Signature: Sex Bachockin	D. 1. 11 110 11 1
Department Head Signature: The Such be with	Date: 12-28-20
3. Finance Division Review	
Comments:	
Comments.	
Recommendation: Approval Non-Approval	· · ·
Finance Signature: Satricia Merull	Date: 12/28/20
Thation digitation. The view of the view	Date. 12/00/00
4. County Executive Review	
Comments:	
Action: Approval Non-Approval	
	- 0//
Executive Signature:	Date: //20/2
	75/20
Revised 01/11/2001 (5/10/ช1)	

#### KENOSHA COUNTY

#### BOARD OF SUPERVISORS

RESOLUTION NO.

Subject: RESOLUTION AUTHORIZING TRANSFER OF TWELVE PARCELS TAKEN BY TAX DEED TO THE STATE OF WISCONSIN DEPARTMENT OF NATURAL RESOURCES FOR UNPAID TAXES AND RECORDING FEES					
FOR UNPAID TAXES AND RECORDING FEE	J				
Original X Corrected □ 2nd Correction □ Resubmitted □					
Date Submitted:	Date Resubmitted:				
Submitted By: County Clerk					
Fiscal Note Attached □ Legal Note Attached □					
Prepared By: John F. Moyer Sr. Asst. Corporation Counsel  Signature: Supplied Supplied Counsel					
WHEREAS, Kenosha County has taken 12 tax delinquent parcels by tax deed (a listing of					

- WHEREAS, Kenosha County has taken 12 tax delinquent parcels by tax deed (a listing of parcel numbers and tax certificates is attached as exhibit A) in 2018 (for 11 of the parcels—in Chiwaukee Prairie) and in 1998 (for the Wheatland parcel), and
- WHEREAS, the State of Wisconsin Department of Natural Resources has expressed an interest in taking the 11 properties in Exhibit B for conservancy in the Chiwaukee Prairie State Natural Area, and
- WHEREAS, these 11 parcels are all wetlands and are not developable, and the state, through the Department of Natural Resources, has agreed to pay Kenosha County \$40,000 for the parcels which will cover the unpaid tax and fees (which total \$38,620.99) and the new recording fees, and
- WHEREAS, many benefits are derived for the public from the return to lawful use of tax delinquent parcels and in this case, the areas will be managed and retained as part of the Prairie, protected under State laws and from the restrictions placed on them as part of a federal coastal grant, and
- WHEREAS, The Wheatland parcel in Exhibit C is in the "New Munster Wildlife Area" with the protections granted by that status, and
- WHEREAS, the State of Wisconsin may be a recipient of tax deeded land under §75.69(2) Wis. Stats or, as in this case, a purchaser, and
- WHEREAS, considerable time and resources have already been expended in coordinating the taking and transfer of these properties.
- NOW THEREFORE BE IT RESOLVED that the Kenosha County Board of Supervisors hereby agrees to authorize the sale of these properties for \$40,000 to the State of Wisconsin and transfer them immediately or as soon as possible to the State of Wisconsin Department of Natural Resources; and

Resolution Re: transfer of tax deed parcels and forgiveness of taxes due. Page 2

BE IT FURTHER RESOLVED now and in the future that the Kenosha County Executive and County Clerk are hereby authorized to execute the appropriate documents in order to execute this transaction in accordance with State law.

Respectfully submitted by:

FINANCE COMMITTEE	<u>Aye</u>	<u>No</u>	<u>Abstain</u>
Terry Rose, Chairman			
Jeffrey Gentz, Vice Chair			Φ,
Ron Frederick			
Jeff Wamboldt			
Edward Kubicki			
Monica Yuhas			П
John Franco			□ <a td="" y<=""></a>

WI DNR - PARCELS IN CHIWAUKEE DEVELOPMENT & WHEATLAND WETLANDS 12 PARCELS TOTAL GENERAL TAX & FEES: \$ 38,620.99 11-Chlwaukee 1-New Munster Wildlife Area 4.5 Acres Lot 5 Blk 38 29 acre (Formerly Sveltis) Lot 4 Bik 27 Lot 15 Blk 17 50 acre (Formerly Skrzyp) (Formerly Economy) Tax Deed Date 03/14/2018 Tax Deed Date 02/13/2018 Tax Deed Date 05/03/2018 93-4-123-194-0350 102nd St 93-4-123-301-0310 3rd Ave 93-4-123-304-0215 3rd Ave Certificate Yr. of Yr. of Principal Certificate Principal Yr. of Yr. of Certificate Yr. of Yr. of Principal Sala Sum Tax Lien Tax No No. Tax Sum Tax Lien Sale Sum Tax Lien 1740409 2008 2009 111.45 1740440 816.15 1740349 2008 2009 2012 2013 383.83 1740897 2009 2010 112.70 1740927 2009 2010 825.32 1740308 2013 2014 574.84 1740236 2010 2011 132,48 1740260 2010 2011 824.24 1740182 2014 2015 59.68 1740348 2011 2012 133.94 1740373 2011 2012 833.09 1740203 2015 419.09 2016 1740311 2012 2013 144.17 1740334 2012 2013 792.95 2016 Taxes were paid in full 1740280 2013 2014 1740302 148.49 2013 2014 816.70 2017 2018 598.32 1740158 2014 2015 139.23 1740176 2014 2015 765.79 2018 1,065.17 1740173 2015 2016 141.36 1740195 777.42 2015 2016 Only partial payments were 831 2016 2017 136.75 848 2016 814.57 2017 made on the other years 2017 137.75 2018 2017 2018 820,50 2018 125.85 2018 822.59 Tax Deed Fee 166.98 Tax Deed Fee 61.51 Tax Deed Fee 58.02 County Clerk Fee 30.00 County Clerk Fee 30.00 County Clerk Fee 30.00 General Tax Total: \$ 1.661.15 General Tax Total: \$ 9,000.83 General Tax Total: \$ 3,288.95 Lot 32 8lk 17 30 acre (Formerly Fleber) Lot 8 Blk 19 28 acre (Formerly Schectman) Lot 7 Blk 4 (Formerly Peto) Тах Deed Date 04/09/2018 Tax Deed Date 05/14/2018 Tax Deed Date 04/09/2018 93-4-123-304-0355 4th Ave 93-4-123-304-0600 4th Ave 93-4-123-322-0825 121st St Certificate Yr. of Yr, of Principal Certificate Yr. of Yr. of Principal Certificate Yr. of Yr. of Principal Tax Sale Sum Tax Lien No. Tax Sale Sum Tax Lien No. Tax Sale Sum Tax Lien 1740945 2010 \$ 652.30 1740381 201: 2012 1740564 951.26 2008 2009 81.94 1740270 2010 2011 976,21 1740352 2012 2013 862.91 1741066 2009 2010 82.87 1740380 201 2012 986.72 1740311 2013 2014 888.77 1740386 2010 97.43 2011 1740351 2012 2013 894.71 1740185 2014 2015 833.36 1740486 2011 98.48 2012 1740310 2013 2014 921.52 1740206 2015 846.01 2016 1740453 2012 2013 \$ 106.00 1740184 2014 2015 864.07 2016 806.63 1740410 859 2017 2013 2014 \$ 109.19 1740205 2015 2016 877.20 2017 2018 812.52 1740203 2014 858 2016 2017 \$ 836.36 2018 817.11 1740229 2015 2016 103.94 2017 2018 5 842.47 R7F 2016 2017 101.07 2018 848.13 2017 101.82 2018 5 2018 93.01 Tax Deed Fee 102.73 Tax Deed Fee 102.95 Tax Deed Fee 263.95 County Clerk Fee County Clerk Fee 30.00 County Clerk Fee 30.00 General Tax Total: \$ 6,951.52 8,832.42 General Tax Total: \$ General Tax Total: \$ 1,372.08 Lot 21 Blk 20 21 acre Lot 22 Blk 20 21 acre (Formerly Corak) (Formerly Corak) Lot 23 Blk 20 23 acre (Formerly Corak) Tax Deed Date 04/10/2018 Tax Deed Date 04/10/2018 Tax Deed Date 04/10/2018 93-4-123-323-1555 127th St 93-4-123-323-1560 127th St 93-4-123-323-1565 127th St Certificate Yr. of Yr. of Principal Certificate Yr. of Yr. of Principal Certificate Yr. of Yr. of Principal No. Tax Sale Sum Tax Lien No Tax Sale Sum Tax Lien No Tax Sale Sum Tax Lien 1740568 2008 2009 81.94 1740569 2008 2009 81 94 1740570 2008 2009 91.78 1741070 2009 2010 82.87 1741071 2009 2010 82.87 1741072 2009 2010 92.81 1740392 2010 97.43 1740393 2011 2010 2011 97.43 1740394 2010 2011 109.11 1740489 2011 98.48 2012 1740490 2011 2012 98.48 1740491 2011 2012 110.28 1740456 2012 2013 106.00 174045 106.00 2012 2013 \$ 1740458 2012 2013 118.73 1740412 2013 109.19 1740413 2014 2013 109.19 1740414 2014 5 2013 2014 122.29 1740208 2014 2015 102.38 1740207 2014 2015 102.38 1740208 2014 2015 114.67 103.94 1740235 2015 2016 1740236 2015 2016 103.94 1740237 2015 2016 116.41 883 2016 2017 101,07 884 201 2017 101.07 885 2016 2017 112.97 2017 2018 5 101.82 101.82 2017 2017 2018 113.79 2018 93.01 93.01 2018 2018 103.96 Tax Deed Fee Tax Deed Fee 263,24 Tax Deed Fee 263.24 263.24 County Clerk Fee 30.00 County Clerk Fee 30.00 County Clerk Fee 30.00 General Tax Total: \$ 1,500.04 1.371.37 General Tax Total: 5 1,371.37 General Tax Total: \$ Lot 6 Bik 20 27 acre (Formerly Corak) Lot 7 Blk 20 21 acre (Formerly Corak) 352nd Ave 1.5 acre (Formerly KKLTrust) Tax Deed Date 04/10/2018 Tax Deed Date 04/10/2018 Tax Deed Date 07/15/1998 93-4-123-323-1595 126th St 93-4-123-323-1600 126th St 95-4-119-104-0110 352nd Ave Certificate Yr. of Yr. of Principal Certificate Yr. of Principal Yr. of Certificate Yr. of Yr. of Principal No Tax Sale Sum Tax Lien Tax Sale Sum Tax Lien Sum Tax Lien No. Tax Sale 1740571 2008 2009 \$ 104.89 1740572 2008 2009 B1,94 160063 1994 29.33 1995 1741073 2009 2010 106.06 174107 2009 2010 82.87 160055 1995 1996 28.94 1740395 2010 2011 5 124.71 1740396 2010 2011 97.43 160049 1998 1997 25.20 1740492 2011 2012 5 126.05 1740493 2011 2012 98,48 1997 1998 23.54 1740459 2012 2013 \$ 135.68 1740460 2012 2013 106.00 22.63 1740415 2013 2014 5 139.75 1740416 2013 2014 109.19 1740209 2014 2015 \$ 131.05 1740210 2014 2015 102.38 1740238 2015 2016 5 133.03 1740239 2015 2016 103.94

886

Tax Deed Fee

County Clerk Fee

2016

2017

General Tax Total: \$

130.81

131.77

120,38

30.00

1,677.42

887

Tax Deed Fee

County Clerk Fee

2016

2017

2018

General Tax Total: \$

2017 5

2018 5

101.07

101.82

93.01

263.24

1,371.37

30,00

Tax Deed Fee

County Clerk Fee

General Tax Total: \$

82.83

10.00

222.47

2017 \$

2018 \$

#### 93-4-123-194-0350

Lot 5, Block 38, Carol Beach Estates Unit 4, being a subdivision of parts of Sections 19 and 20, Township 1 North, Range 23 East of the Fourth Principal Meridian. Said land being in the Village of Pleasant Prairie, County of Kenosha, State of Wisconsin.

#### 93-4-123-301-0310

Lot 4 in Block 27 in Carol Beach Estates Unit No. 3, a Subdivision of the Northwest Fractional Quarter of Section 29 and a part of the Northeast Quarter of Section 30, according to the Plat thereof recorded October 11, 1948 in Volume 9 of plats, page 23, as Document No. 308086, all in the Township 1 North, Range 23 East of the Fourth Principal Meridian, lying and being in the Village of Pleasant Prairie, Kenosha County, Wisconsin.

#### 93-4-123-304-0215

Lot 15 in Block 17 in Carol Beach Estates Unit No. 2, a subdivision of the East ½ of Section 30 and part of fractional Section 29, Township 1 North, Range 23 East of the Fourth Principal Meridian. Said land being in the Village of Pleasant Prairie, County of Kenosha and State of Wisconsin.

#### 93-4-123-304-0355

Lot 32, Block 17, Carol Beach Estates, Unit 2, a subdivision of the East 1/2 of Section 30, and part of fractional Section 29, all in Township 1 North, Range 23 East of the Fourth Principal Meridian. Said land being in the Village of Pleasant, County of Kenosha, State of Wisconsin

#### 93-4-123-304-0600

Lot 8, Block 19, Carol Beach Estates Unit No. 2, a subdivision of part of the East 1/2 of Section 30 and part of fractional Section 29, Township 1 North, Range 23 East of the Fourth Principal Meridian. Said land being in the Village of Pleasant Prairie, County of Kenosha, State of Wisconsin.

#### 93-4-123-322-0825

Lot 7 in Block 4 in Chiwaukee Development Company's First Subdivision, of part of fractional Section 32, Township 1 North, Range 23 East of the Fourth Principal Meridian, according to the plat thereof recorded October 1, 1948 in Volume 9 of plats, page 22. Said land being in the Village of Pleasant Prairie, County of Kenosha, State of Wisconsin

#### 93-4-123-323-1555

Lot 21, Block 20, Chiwaukee Development Company's Second Subdivision, said Subdivision being in Section 32, Township 1 North, Range 23 East of the Fourth Principal Meridian, according to the plat and survey of said Subdivision, on file and of record in the office of the Register of Deeds of Kenosha County, Wisconsin. Said land being in the Village of Pleasant Prairie, County of Kenosha and State of Wisconsin.

#### 93-4-123-323-1560

Lot 22, Block 20, Chiwaukee Development Company's Second Subdivision, said subdivision being in Section 32, Township 1 North, Range 23 East of the Fourth Principal Meridian, according to the plat and survey of said subdivision, on file and of record in the office of the Register of Deeds of Kenosha County, Wisconsin. Said land being in the Village of Pleasant Prairie, County of Kenosha, State of Wisconsin.

#### 93-4-123-323-1565

Lot 23, Block 20, Chiwaukee Development Company's Second Subdivision, said subdivision being in Section 32, Township 1 North, Range 23 East of the Fourth Principal Meridian, according to the plat and survey of said subdivision, on file and of record in the office of the Register of Deeds of Kenosha County, Wisconsin. Said land being in the Village of Pleasant Prairie, County of Kenosha, State of Wisconsin.

#### 93-4-123-323-1595

Lot 6, Block 20, Chiwaukee Development Company's Second Subdivision, said subdivision being in Section 32, Township 1 North, Range 23 East of the Fourth Principal Meridian, according to the plat and survey of said subdivision, on file and of record in the office of the Register of Deeds of Kenosha County, Wisconsin. Said land being in the Village of Pleasant Prairie, County of Kenosha, State of Wisconsin.

#### 93-4-123-323-1600

Lot 7, Block 20, Chiwaukee Development Company's Second Subdivision, said subdivision being in Section 32, Township 1 North, Range 23 East of the Fourth Principal Meridian, according to the plat and survey of said subdivision, on file and of record in the office of the Register of Deeds of Kenosha County, Wisconsin. Said land being in the Village of Pleasant Prairie, County of Kenosha, State of Wisconsin.

#### 95-4-119-104-0110

The following described real estate situate in the Town of Wheatland, County of Kenosha, State of Wisconsin, to-wit: Commence in the Southeast Corner of the Northeast Quarter of the Southeast Quarter of Section 10, Town 1 North Range 19 East of the Fourth Principal Meridian; run thence North 20 Rods; thence West 12 Rods; thence South 20 Rods; thence East 12 Rods to the place of beginning.



Claudished 1858



1 inch = 64 feet Date Printed: 12/17/2020




DISCLAIMER. This map is neither a legally recorded map nor a survey and is not intended to be used as one. This drawing is a compilation of records, data and information located in various state, county and municipal offices and other sources affecting the area shown and is to be used for reference purposes only. Kenosha County is not responsible for any inaccuracies herein contained. If discrepancies are found, please contaid Kanosha County.



Mabrighed Valo



1 inch = 35 feet Date Printed: 12/17/2020



DISCLAIMER This map is neither a legally recorded map nor a survey and is not intended to be used as one. This drawing is a compilation of records, data and information located in various state, county and municipal offices and other sources affecting the area shown and is to be used for reference purposes only. Kenosha County is not responsible for any inaccuracies herein contained. If discrepancies are found, please contact Kenosha County is





1 inch = 49 feet Date Printed: 12/17/2020



DISCLAIMER This map is neither a legally recorded map nor a survey and is not intended to be used as one. This drawing is a compilation of records, data and information located in various state, county and municipal offices and other sources affecting the area shown and is to be used for reference purposes only. Kenosha County is not responsible for any inaccuracies herein contained. If discrepancies are found, these contact Kenosha County is not responsible for any inaccuracies herein contained.





1 inch = 35 feet Date Printed: 12/17/2020

30	17,5.0'	
775.00	304-0350 175:0'	75.07
775.0 <sup>1</sup>	304-0355 175:0'	0.002
75.07	304-0360	25.07
DISCLAIMER This map is neither a legally recorded map nor a survey and	17.5.0  17.5.0  Annual San Annual	20.5

DISCLAIMER This map is neither a legally recorded map nor a survey and is not intended to be used as one. This drawing is a compilation of records, data and information located in various state, county and municipal offices and other sources affecting the area shown and is to be used for reference purposes only. Kenosha County is not responsible for any inaccuracies herein contained. If discrepancies are found, please contact Kenosha County





1 inch = 66 feet Date Printed: 12/17/2020



DISCLAIMER This map is neither a legally recorded map nor a survey and is not intended to be used as one. This drawing is a compilation of records, data and information located in various state, county and municipal offices and other sources affecting the area shown and is to be used for reference purposes only. Kenosha County is not responsible for any inaccuracies herein contained. If discrepancies are found, please contact Kenosha County is



Salabhunon (88)



1 inch = 64 feet Date Printed: 12/17/2020



DISCLAIMER This map is neither a legally recorded map nor a survey and is not intended to be used as one. This drawing is a compilation of records, data and information located in various state, county and municipal offices and offices affecting the area shown and is to be used for reference purposes only. Kenosha County is not responsible for any inaccuracies herein contained. If discrepancies are found, please contact Kenosha County is





1 inch = 126 feet Date Printed: 12/17/2020



DISCLAIMER This map is neither a legally recorded map nor a survey and is not intended to be used as one. This drawing is a compilation of records, data and information located in various state, county and municipal offices and other sources affecting the area shown and is to be used for reference purposes only. Kenosha County is not responsible for any inaccuracies herein contained. If discrepancies are found, please contact Kenosha County





1 inch = 69 feet Date Printed: 12/17/2020



DISCLAIMER This map is neither a legally recorded map nor a survey and is not intended to be used as one. This drawing is a compilation of records, data and information located in various state, county and municipal offices and other sources affecting the area shown and is to be used for reference purposes only. Kenosha County is not responsible for any inaccuracies herein contained. If discrepancies are found, please contact Kenosha County

### Kenosha County Administrative Proposal Form

1. Proposal Overview Division: Human Resources Department: Administration	AND THE PERSON NAMED IN COLUMN TO TH
Proposal Summary (attach explanation and required documents):	
Kenosha County self-insures its Worker's Compensation coverage. E County must renew its commitment to self-insure Worker's Compensation communicate that commitment to the State of Wisconsin Department Development. Self-insuring Worker's Compensation has been an effermanaging the cost assocated with work-related injuries and is an advantagement and the self-insuring the	otion and of Workforce ective tool in
Dept./Division Head Signature:	Date: 12/22/20
2. Department Head Review Comments:	
Recommendation: Approval Non-Approval	
Department Head Signature:	Date:
3. Finance Division Review Comments:	
Recommendation: Approval 🔲	
Finance Signature: Jatricia Merrill	Date: 12/23/2020
4. County Executive Review Comments:	
Action: Approval Non-Approval   Executive Signature:	Date: /3/30/20
Δ.	109

Revised 01/11/2001 (5/10/01)

### DISTRIBUTION

- Original Returned to Requesting Dept.
- Department attaches the Original to the Resolution to County Board
- Copy to Secretary of Oversight Committee to distribute in packets with Resolution
- Copy to Requesting Department File



### BOARD OF SUPERVISORS

### RESOLUTION NO.

Subject: Resol Comp	ution to approve Kenosha County	's intent and agreement to sel	f-insure for Worker's
Original	Corrected	2nd Correction	Resubmitted
Date Submitted:	January 14, 2021	Date Resubmitted:	11.00
Submitted By:	Finance & Administration Committee		
Fiscal Note Attac	ched	Legal Note Attached	
	lara-lin Tappa, Director sion of Human Resources	Signature: Lan Lan	Tapa
		0	
WHEREAS,	the County of Kenosha is a qual-	ified political subdivision of the	he State of Wisconsin;
WHEREAS,	the Wisconsin Worker's Compenthe Act either insure their liabil authorized to do business in Wisliabilities with a carrier and there compensation risk and payment;	lity with worker's compensate sconsin, or be exempted (self- beby assume the responsibility)	ion insurance carriers insured) from insuring
WHEREAS,	the State and its political sub- without a special order from (Department) if they agree to rep comply with the Act and rules of	n the Department of Word faithfully all compensable	rkforce Development
WHEREAS,	the Finance and Administration C the continuation of the self-insure	Committee at its January 14, 2 ed worker's compensation prog	021 meeting approved gram; and

NOW, THEREFORE BE IT RESOLVED, that the Kenosha County Board of Supervisors does ordain as follows: Provide for the continuation of a self-insured worker's compensation program that is currently in effect; and authorize the Director of Human Resources to forward certified copies of this resolution to the Worker's Compensation Division, Wisconsin Department of Workforce Development.

## $\label{lem:Resolution-Reauthorization} Resolution-Reauthorization\ of\ Worker's\ Compensation\ Self-Insurance\ Page\ 2$

### Approved by:

FINANCE/ADMINISTRATION COMMITTEE	Aye	<u>No</u>	Abstain	Excused
Terry Rose, Chairman				
Ronald Frederick				
Jeffrey Gentz				
Edward Kubicki				
Monica Yuhas				
John Franco				
Jeffrey Wamboldt				



# BOARD OF SUPERVISORS RESOLUTION NO.

Subject: Resolution to request increased funding from the State for County Child Support Services		
Original X Corrected 2 <sup>nd</sup> Correction Resubn	nitted	
Date Submitted:	Date Resubmitted:	
Submitted by: Nina Taylor, Director of Workforce Development		
Fiscal Note Attached	Legal Note Attached □	
Prepared by: Dustin Feeney, Child Support Manager	Signature: Dufin Funny OAB33293F33140A.	

**WHEREAS**, Kenosha County administers the Child Support Enforcement Program on behalf of the state, providing services to 12,000 Kenosha County families including paternity establishment, obtaining child support and health insurance orders for children, and enforcing and modifying those orders; and

**WHEREAS**, our children's well-being, economic security and success in life are enhanced by parents who provide financial and emotional support; and

**WHEREAS**, County child support programs collected \$935 Million in child support during 2019 and established 98,405 health insurance orders for Wisconsin children; and

**WHEREAS**, Kenosha County's Child Support Services provides services to children as well as custodial and non-custodial parents that reduce childhood poverty rates, establish parental rights and promote the involvement of both parents in the lives of their children; and

**WHEREAS**, the economic security and social service programs provided by Kenosha County's Child Support Services are needed by Wisconsin children and families now more than ever due to the economic downturn caused by COVID-19; and

**WHEREAS**, State funding for county child support services has failed to keep up with county agency costs, which have steadily increased due to growing caseloads, inflation and new federal regulations; and

**WHEREAS**, Wisconsin's Child Support Enforcement Program has fallen from 2<sup>nd</sup> in the nation for collecting current support to 5th; and

- **WHEREAS**, Wisconsin's decreased performance has led to the state losing out on an estimated \$70,000 in potential federal incentive payments between Calendar Year 2019 and 2020; and
- **WHEREAS**, an abrupt federal interpretation change in June 2019 eliminated \$4.2 million in federal birth cost recovery matching funds for Wisconsin; and
- **WHEREAS**, Wisconsin's strong performance in child support is at risk without additional state funding. Further drops in performance would result in additional reductions to federal funding for Wisconsin; and
- **WHEREAS**, decreased federal funding results in less funding for Kenosha County's Child Support Program. This could lead to reductions in child support enforcement staff and services and reduced child support collections; and
- **WHEREAS**, new state investments in child support are amplified by a generous federal match. Every \$1 of state GPR invested in the Child Support Program generates roughly \$2 in federal matching funds; and
- **WHEREAS**, Wisconsin's Child Support Enforcement Program is incredibly cost-effective, collecting an average of \$6.20 in support for every dollar invested in the program.
- **NOW, THEREFORE, BE IT RESOLVED** that the Kenosha County Board of Supervisors respectfully requests that state funding for county child support agencies be increased by \$4 million GPR in each fiscal year of the 2021-23 Wisconsin state budget, which will generate approximately \$7.7 million in additional federal funding each year. This investment will ensure that Wisconsin counties can continue to effectively provide economic support to our children.
- IT IS FURTHER RESOLVED that a copy of this resolution be forwarded by the County Clerk to the Governor of the State of Wisconsin, State Senators and State Representatives representing Kenosha County, the Secretary of the Wisconsin Department of Administration, and the Wisconsin Counties Association for consideration.

HUMAN SERVICES COMMITTEE:				
Docustigned by: Laura Bulsky DeBott 19773441	<u>Aye</u>	<u>No</u>	<u>Abstain</u>	Excused
	X			
Laura Belsky, Chairman				
7F6D491600424EB	X			
Andy Berg, Vice-Chairman				
9000CFA1F1A48E	$\square$	П	П	П
Jerry Gulley	<u></u>	_	_	_
David Celebre				·
DocuSigned by:  July  OBERS 504 BB 174 EB.	X	П	П	П
Sandra Beth	_	_	_	_
— Docustigned by:  Erin. Pulker — 508/178278504EB	X			
Erin Decker				
Docustigned by:  Low Withdet  DS1BD7AA8EB47F	X			
Lon Wienke				

### KENOSHA COUNTY BOARD OF SUPERVISORS

RESOL	UTION	NO.	

Subject: Resolution to Approve the Appointment of Ms. Jennifer Freiheit to Serve as a				
Member of the Local Emergency Planning Committee (Group #2 - Health Service)				
Original □ Corrected □ 2nd Correction □ Resubmitted		Resubmitted		
Date Submitted: December 15, 2020		Date Resubmitted:		
Submitted By: Judi	ciary & Law Committee			
Fiscal Note Attached		Legal Note Attaches		
Prepared By: Lt. Horace J. Staples, MSCJ		Signature:	1-7-	
Director of Emergency Management		MA	Doube	

WHEREAS, under County Executive Appointment #2020/21-10, the County Executive has appointed Ms. Jennifer Freiheit to serve as a three-year term as a member of the Local Emergency Planning Committee (Group #2 – Health Service), and;

WHEREAS, the Judiciary & Law Committee has reviewed the County Executive's request for review and approval of his appointment of the above named to serve on this Committee and is recommending to the County Board the approval of this appointment, and;

BE IT FURTHER RESOLVED, that the Kenosha County Board of Supervisors approves the appointment of Ms. Jennifer Freiheit to serve as a member of the Local Emergency Planning Committee (Group #2 – Health Service) immediately upon confirmation of the County Board and to continue until the 31<sup>st</sup> day of January 2023, or until a successor is appointed by the County Executive and confirmed by the Kenosha County Board of Supervisors.

Respectfully submitted,

### JUDICIARY & LAW ENFORCEMENT COMMITTEE

<u>A</u>	<u>Lye</u>	No	Abstain	Excused
Boyd Frederick, Chairperson				X
David Celebre, Vice-Chairperson				F
Jeff Wamboldt				F
Lawa Bulsky Lawa Belsky Lawa Belsky				
DocuSigned by:  Mark Nordigian		□k		
Sharon Pomaville Sharon Pomaville	Ä			
Jerry Gulley  Jerry Gulley  Jerry Gulley	×			

### Kenosha County Administrative Proposal Form

1. Proposal Overview Division: Law Enforcement Department: SHERIFF	
Proposal Summary (attach an explanation and required documents):	
A resolution to approve the appointment of Ms. Jennifer Freiheit to set the Kenosha County Local Emergency Planning Committee (Group & beginning immediately upon confirmation of the County Board and 31st day of January 2023, or until a successor is appointed by the Confirmed by the Kenosha County Board of Supervisors. Ms. Freiheit pay. Ms. Freiheit will succeed Ms. Cynthia Johnson.	#2 - Health Service), to continue until the ounty Executive and eit will serve without
Dept./Division Head Signature:	Date: 11/17/2020
2. Department Head Review Comments:	
Recommendation: Approval Non-Approval Department Head Signature:	Date: //-/7-2020
3. Finance Division Review Comments:	
Recommendation: Approval Non-Approval	
Finance Signature	Date:
4. County Executive Review Comments:	
Action: Approval Non-Approval	
Executive Signature:	Date:

Revised 01/11/2001 (5/10/01)

### DISTRIBUTION

- Original Returned to Requesting Dept.
- Department attaches the Original to the Resolution to County Board
- Copy to Secretary of Oversight Committee to distribute in packets with Resolution
- Copy to Requesting Department File



Jim Kreuser, County Executive

1010 - 56<sup>th</sup> Street, Third Floor Kenosha, Wisconsin 53140 (262) 653-2600 Fax: (262) 653-2817

### **ADMINISTRATIVE PROPOSAL**

### **COUNTY EXECUTIVE APPOINTMENT 2020/21-10**

RE: KENOSHA COUNTY LOCAL EMERGENCY PLANNING COMMITTEE

TO THE HONORABLE KENOSHA COUNTY BOARD OF SUPERVISORS:

Placing special trust in her judgment and based upon her qualifications, I hereby submit to the Honorable Kenosha County Board of Supervisors for its review and approval the name of

Ms. Jennifer Freiheit, Director Kenosha County Division of Health 8600 Sheridan Road Kenosha, WI 53143

to serve on the Kenosha County Local Emergency Planning Committee (Group #2 – Health Service) beginning immediately upon confirmation of the County Board and continuing until the 31<sup>st</sup> day of January, 2023 or until a successor is appointed by the County Executive and confirmed by the Kenosha County Board of Supervisors.

Ms. Freiheit will serve without pay.

Ms. Freiheit will be succeeding Ms. Cynthia Johnson.

Respectfully submitted this 12th day of November, 2020.

Jim Kreuser

Kenosha County Executive

# COUNTY OF KENOSHA OFFICE OF THE COUNTY EXECUTIVE JIM KREUSER

## APPOINTMENT PROFILE KENOSHA COUNTY COMMISSIONS, COMMITTEES, & BOARDS

(Please type or prin	it)			
Name: Jenniler M Fr Firs		Middle	Last	
Residence Address	:			
Previous Address i	f above less than	5 years: na		
Occupation: Kenosi	Company	actor	Title	
Business Address:	8600 Sheridan Road	l, Ste 500; Kenosha, W	/  53   43	
Telephone Number	: Residence 414	7586478	Business 26260	056760
Daytime Telephone	e Number 26245	53112		
Mailing Address Pr	reference: Busin	ess (	Residence ( )	
Email Address: 191	ı.freiheit@kanoshacoı	inty org		
Do you or have you past 5 years?	done business ( Yes ( )	vith any part of K No ( 🗸	lenosha County Gove	rument in the
If yes, please attach	a detailed docu	ment		
	abor, business o		iblic service organizal Anization, and indicat	
Special Interests. I but may not have be			in which you have a	special interest
Fresh Start Learn	ing Inc and Pu	rpose Filled Pur	se program	

\*If more space is needed, please attach another sheet

Kenosha County Commissions, C Appointment Profile - Page 2	Committees, & Boards
Nomince's Supervisory District	na
Governmental Services: List ser all Division of Health services	vices with any governmental unit.
Additional Information: List any benefit the Board, Committee, Cosee CV; 18 years of emergen	
appointee, to have a member of y that may come under the inquiry committee. A committee member	inappropriate for you, as a current or prospective your immediate family directly involved with any action or advice of the appointed board, commission, or er declared in conflict would be prohibited from voting olvement" had been declared and may result in nosha County
	Signature of Nominee
	Signature of Nonninee
	Date (12/: /7
	ha County Executive S6th Street ia, WI 53140
	(For Office Use Only)
Appointed To	mmission/Committee/Board
Term: Beginning _	Ending
Confirmed by the Kenosha Coun	ty Board on:
New Appointment	Reappointment
	Previous Terms:



#### **BOARD OF SUPERVISORS**

### RESOLUTION NO.

Subject: Kenosha County Public Snowmobile Trail Funding			
Original $\square$ Corrected $\square$ 2 <sup>nd</sup> Correction $\square$ Resubmitted $\square$			
Date Submitted: 1/04/2021	Date Resubmitted:		
Submitted by: Matthew Collins			
Fiscal Note Attached $\square$	Legal Note Attached $\square$		
Prepared by: Matthew Collins	Signature:		

WHEREAS, Kenosha County currently has 71.2 miles of public snowmobile trail that is maintained by contract service with the Kenosha County Snowmobile Club Alliance (KCSCA), and

WHEREAS, the Kenosha County Public Snowmobile Trail is eligible for 100% reimbursable funds under Sec. 23.09(26), Wis. Stats., for such eligible maintenance, acquisition, insurance and development costs, and

WHEREAS, Kenosha County currently functions as a "pass-through" entity for maintenance funds paid by the DNR to the County and subsequently paid to the KCSCA, and

NOW, THEREFORE BE IT RESOLVED, that the Kenosha County Board of Supervisors hereby authorizes the Department of Public Works to act on behalf of Kenosha County to submit an application to the State of Wisconsin Department of Natural Resources for any financial aid that may be available; sign documents; and take necessary action to undertake, direct and complete the approved project.

# WDNR Snowmobile Trail Program January 4, 2021

Respectfully Submitted:				
Committee:	Aye	Nay	Abstain	Excused
Bill Grady, Chairperson				
John Franco, Vice Chairperson			_	
Supervisor Laura Belsky				
Supervisor Andy Berg	•			
Supervisor Gabe Nudo	•			
Supervisor Sharon Pomaville				
Supervisor Zach Rodriguez	•			

### FINANCE/ADMINISTRATION COMMITTEE

	Aye	Nay	Abstain	Excused
Supervisor Terry W. Rose, Chair				
Supervisor Jeffrey Gentz, Vice-Chair				
Supervisor John Franco Supervisor Ronald J. Frederick				
Supervisor Ed Kubicki				
Supervisor Jeff Wamboldt	_			
Supervisor Monica Yuhas	_ 🔲			



#### BOARD OF SUPERVISORS

### RESOLUTION NO.

Subject: Resolution to maintain Wisconsin Bird City status and recognize the 2021 International Migratory Bird Day Proclamation			
Original $\square$ Corrected $\square$ 2 <sup>nd</sup> Correction $\square$ Resubmitted $\square$			
Date Submitted: 1/04/21	Date Resubmitted:		
Submitted by: Matthew Collins			
Fiscal Note Attached $\square$	Legal Note Attached $\square$		
Prepared by: Matthew Collins	Signature:		

WHEREAS, migratory birds are some of the most beautiful and easily observed wildlife that share our communities; and

WHEREAS, many citizens recognize and welcome migratory songbirds as symbolic harbingers of spring; and

WHEREAS, these migrant species also play an important economic role in our community, controlling insect pests and generating millions in recreational dollars statewide; and

WHEREAS, migratory birds and their habitats are declining throughout the Americas, facing a growing number of threats on their migration routes and in both their summer and winter homes; and

WHEREAS, public awareness and concern are crucial components of migratory bird conservation; and

WHEREAS, citizens enthusiastic about birds, informed about the threats they face, and empowered to help address those threats can directly contribute to maintaining healthy bird populations; and

WHEREAS, since 1993 International Migratory Bird Day (IMDB) has become a primary vehicle for focusing public attention on the nearly 350 species that travel between nesting habitats in our communities and throughout North America and their wintering grounds in South and Central America, Mexico, the Caribbean, and southern U.S.; and

International Migratory Bird Day Proclamation January 4, 2021 Page 2

WHEREAS, hundreds of thousands of people will observe IMDB, gathering in town squares, community centers, schools, parks, nature centers, and wildlife refuges to learn about birds, take action to conserve them, and simply to have fun; and

WHEREAS, while IMDB officially is held each year on the second Saturday in May, its observance is not limited to a single day, and planners are encouraged to schedule activities on the dates suited to the presence of both migrants and celebrants; and

WHEREAS, IMDB is not only a day to foster appreciation for wild birds and to celebrate and support migratory bird conservation, but also a call to action; and

NOW, THEREFORE BE IT RESOLVED, that Kenosha County Board of Supervisors proclaim Saturday, September 18<sup>th</sup>, 2021 to be International Migratory Bird Day in Kenosha County and urge all citizens to celebrate this observance on September 18<sup>th</sup> at the Pringle Nature Center and to support efforts to protect and conserve migratory birds and their habitats in our community and the world at large.

International Migratory Bird Day Proclamation January 4, 2021 Page 3

Respectfully Submitted:				
Committee:	Aye	Nay	Abstain	Excused
Bill Grady, Chairperson	<u></u>			
John Franco, Vice Chairperson				
Supervisor Laura Belsky	<del></del>			
Supervisor Andy Berg				
Supervisor Gabe Nudo				
Supervisor Sharon Pomaville				
Supervisor Zach Rodriguez	<u></u>			

International Migratory Bird Day Proclamation January 4, 2021 Page 4

### FINANCE/ADMINISTRATION COMMITTEE

	Aye	Nay	Abstain	Excused
Supervisor Terry W. Rose, Chair				
Supervisor Jeffrey Gentz, Vice-Chair				
Supervisor John Franco				
Supervisor Ronald J. Frederick	_			
Supervisor Ed Kubicki				
Supervisor Jeff Wamboldt	_			
Supervisor Monica Yuhas	_			

### **COUNTY OF KENOSHA**

### Division of Planning & Development

Andy M. Buehler, Director Division of Planning & Development 19600 75<sup>th</sup> Street, Suite 185-3 Bristol, WI 53104-9772 (262) 857-1895

#### MEMORANDUM

Communication to Kenosha County Board of Supervisors (For Informational Purposes Only)

As required by Section 59.69(2)(e), the following report is being made on the petitions to the <u>February 10</u>, <u>2021</u> Planning, Development & Extension Education Committee meeting that have been filed in the Kenosha County Clerk & Kenosha County Planning & Development Offices for future consideration by the County Board.

- Geoffrey Cook & Mardell M. Cook, 33719 Academy Rd., Burlington, WI 53105 (Owner), Brad Cook, 33719 Academy Rd., Burlington, WI 53105 (Agent), requesting a Certified Survey Map on Tax Parcel #95-4-119-034-0400, located in the southeast ¼ of Section 3, T1N, R19E, Town of Wheatland.
- 2. **John P. Lourigan Trust**, 844 172<sup>nd</sup> Ave., Union Grove, WI 53182 (Owner), John P. Lourigan, 844 172<sup>nd</sup> Ave., Union Grove, WI 53182 (Agent), requesting a **rezoning** from A-1 Agricultural Preservation Dist., C-1 Lowland Resource Conservancy Dist. & PUD Planned Unit Development Overlay Dist. to A-1 Agricultural Preservation Dist., R-2 Suburban Single-Family Residential Dist., C-1 Lowland Resource Conservancy Dist. & PUD Planned Unit Development Overlay Dist. on Tax Parcel #45-4-221-091-0314, located in the east ½ of Section 9, T2N, R21E, Town of **Paris**.
- 3. **John P. Lourigan Trust**, 844 172<sup>nd</sup> Ave., Union Grove, WI 53182 (Owner), John P. Lourigan, 844 172<sup>nd</sup> Ave., Union Grove, WI 53182 (Agent), requesting a **Certified Survey Map** on Tax Parcel #45-4-221-091-0314, located in the east ½ of Section 9, T2N, R21E, Town of **Paris**.
- 4. Approval of Minutes
- 5. Citizens Comments
- 6. Any Other Business Allowed by Law
- 7. Adjournment

Sincerely,

DocuSigned by:

ANDY M. BUEHLER, Director

Division of Planning & Development

AMB:BF:aw



## COUNTY CLERK

1010 - 56th Street Kenosha WI 53140 (262) 653-2552 Fax: (262) 653-2564

### **CLAIM AGAINST KENOSHA COUNTY**

FULL NAM	E <u>LISA SPAA</u>	Υ	DATE <u>12/14/2020</u>	
ADDRESS	7747 105TH	I AVE		
	PLEASANT	PRAIRIE, W	<u>/I 53158</u>	
TELEPHON	NE NUMBER:	Home:	262-995-4201	
		Work:		
DATE & TII	ME OF ACCID	ENT OR LOSS	S_11/18/2020 9:39PM	
LOCATION	OF ACCIDEN	T STH	50 WB .47 MI E OF 236TH AVE IN THE VILLAG	iΕ
		OF PA	ADDACK LAKE	
DESCRIPTI	ON OF ACCID	ENT OR LOSS	S OFFICER BACKED INTO PARKED	
VEHICLE	BEHIND AME	RICAN FAMII	LY INSURANCE OFFICE	
WITNESS:	Name			
	Address			
	Phone	FI	-	
AMOUNT C	OF CLAIM (dam	ages) \$ UN	NKNOWN	
	'S SIGNATURI		Spaau	
		and the second s	other supporting data to this form.	
	· ·	50 RAUE	COUNTY CLERK	
	ng managang menggapang dan Bada Pada (1986) 1986 Pada (1986)	$1010 - 56^{\text{TH}} \text{ S}$	TREET	
		KENOSHA V	WI 53140	